Cameron Park Community Services District 2502 Country Club Drive Cameron Park, CA 95682



## Covenants, Conditions & Restrictions (CC&R) Committee Meeting Monday, January 8th, 2024 5:30 p.m.

## Cameron Park Community Center – Social Room

## 2502 Country Club Drive Cameron Park, CA 95682

## Agenda

#### Members: Tim Israel (TI), Sid Bazett (SB), Bob Dutta (BD) Candice Hill Calvert (CHC), Terry Eastwood (TE) Alternate: Dawn Wolfson (DW)

Staff: CC&R Compliance Officer Jim Mog, General Manager Alan Gardner

#### CALL TO ORDER

#### ROLL CALL

Public testimony will be received on each agenda item as it is called. The principal party on each side of an issue is allocated 10 minutes to speak, individual comments are limited to 3 minutes except with the consent of the Committee; individuals shall be allowed to speak on an item only once. Members of the audience are asked to volunteer their name before addressing the Committee. The Committee reserves the right to waive said rules by a majority vote.

#### APPROVAL OF AGENDA

#### 1. APPROVAL OF CONFORMED AGENDA

a. Conformed Agenda – CC&R Meeting – December 4<sup>th</sup>, 2023

#### **OPEN FORUM**

Members of the public may speak on any item not on the agenda that falls within the responsibilities of the Committee.

#### **DEPARTMENT MATTERS**

- 2. Nomination of Committee Chair and Vice Chair
- 3. CC&R Appeal 3900 Placitas. Transmittal Attached
- 4. Welcome Back and Tutorial about the role of CCR, responsibility, meeting dates, etc.

#### 5. Monthly Staff Report

- a. Open Violations, CC&R Violation Manager Case Detail Report (written report)
  - Total Cases Open =
    - Courtesy Notices 10
    - Initial Notices 10
    - Final Notices 4
    - Pre-legal Notices 3
    - Referred to Legal 0
    - Outside Agency 2
  - Prior Month's Cleared Cases 4
  - Prior Month's New Cases 2
- b. Architectural Review Projects Period December 2023
  - Projects Reviewed 16
  - Projects Approved 16

Summary of ARC Projects:

- $\circ$  Roofs 7
- Solar 3
- Tree Removals 1
- $\circ$  Fences 0
- $\circ$  New Home Const. 0
- ADU/JADU 0
- Swimming Pool 1
- $\circ$  Exterior House Paint 0
- $\circ$  Carport 0
- Deck 1
- $\circ$  Exterior Renovation 0
- Siding Replacement 1
- $\circ$  Detached Garage 0
- Gazebo/Pergola/Patio Cover 1
- $\circ$  Storage Shed 1
- Window Replacement 0

#### 6. Staff Updates – (Not an action item)

a. Pre-Legal Notices sent:

CCR23-1014 – 2885 Holly Hills Lane – Cameron Park N. #2 – Clause 3 Architectural Review required for a frontage fence. Pre-Legal sent for fence not in conformance with CC&Rs and Cameron Park Fence Guidelines.

- 7. Items for Future CC&R Committee Agendas
- 8. Items to take to the Board of Directors

#### MATTERS TO AND FROM COMMITTEE MEMBERS & STAFF

ADJOURNMENT

Cameron Park Community Services District 2502 Country Club Drive Cameron Park, CA 95682



## Covenants, Conditions & Restrictions (CC&R) Committee Meeting Monday, December 4<sup>th</sup>, 2023 5:30 p.m.

## Cameron Park Community Center – Social Room

## 2502 Country Club Drive Cameron Park, CA 95682

## **Conformed Agenda**

Members: Chair, Eric Aiston (EA) V. Chair, Bob Dutta (BD) Candice Hill Calvert (CHC) Director Dawn Wolfson (DW), Kristen Wiederhold (KW) Alternate: Tim Israel (TI)

Staff: CC&R Compliance Officer Jim Mog, Interim General Manager Jill Ritzman

CALL TO ORDER - 5:30

**ROLL CALL** – *BD/CHC/DW/KW* – *EA* - *Absent* 

Public testimony will be received on each agenda item as it is called. The principal party on each side of an issue is allocated 10 minutes to speak, individual comments are limited to 3 minutes except with the consent of the Committee; individuals shall be allowed to speak on an item only once. Members of the audience are asked to volunteer their name before addressing the Committee.

**APPROVAL OF AGENDA** – 4-0 Approved

- **1.** APPROVAL OF CONFORMED AGENDA 4-0 Approved
  - a. Conformed Agenda CC&R Meeting November 6<sup>th</sup>, 2023

#### **OPEN FORUM**

Members of the public may speak on any item not on the agenda that falls within the responsibilities of the Committee.

#### **DEPARTMENT MATTERS**

- 2. Monthly Staff Report
  - a. Open Violations, <u>CC&R Violation Manager Case Detail Report</u> (written report)
    - Total Cases Open = 37
      - Courtesy Notices 8
      - Initial Notices 12
      - Final Notices 4
      - Pre-legal Notices 3
      - Referred to Legal 0
      - Outside Agency 2
    - Prior Month's Cleared Cases 30
    - Prior Month's New Cases 7
  - b. Architectural Review Projects Period November 2023
    - Projects Reviewed 21
    - Projects Approved 21

Summary of ARC Projects:

- Roofs 9
- Solar 2
- Tree Removals 1
- Fences 1
- New Home Const. 1
- ADU/JADU 1
- $\circ$  Swimming Pool 2
- $\circ$  Exterior House Paint 0
- Carport 0
- $\circ$  Deck 1
- $\circ$  Exterior Renovation 0
- Siding Replacement 0
- Detached Garage 1
- Gazebo/Pergola/Patio Cover 0
- Storage Shed 1
- Window Replacement 1

#### 3. Pre-Legal Request – Review and Provide Decision

a. CCR23-1014 – 2885 Holly Hills Ln. -Cameron Park N. Unit 2 – Architectural Review Approval not procured to construct a fence across frontage. The fence that was installed exceeds the maximum height of 40" for a closed construction design. – *Approved for Pre-Legal 4-0.* 

#### 4. Staff Updates – (Not an action item)

- a. An appeal request for a shed removal at 3900 Placitas Dr. has been submitted by the owner. As per policy, this appeal will be forwarded and presented to the Board of Directors.
- b. Staff investigated all the Bar J Ranch communities for illegal steel structures that were discussed during review of a non-compliant shed installation. Staff has found 6 large steel storage structures over 120 sq. feet that would require both a CPCSD ARC approval and EDC County Permit. Staff will review these structures with the County to determine a direction to proceed.
- c. Staff has updated the ARC Application and the increased fees for release in 2024 through 2025. The ARC department updates these items bi-annually using neighboring CSD's rate sheets to be in line with our neighboring CSD. Rates are still less than EDHCSD but within reason. The new application and fee increase has been approved by the ARC Committee and will be forwarded to the Board of Directors for approval and release.
- d. The Neighborhood Campaigns.

Staff have completed the Cameron Park N. #2 Campaign and are currently working the violations. Sections of Cameron Park #12 campaign are completed, and staff is working those violations. Cameron Park N. #3 Campaign is still underway. This community is scheduled to be completed by end of December.

- 5. Items for Future CC&R Committee Agendas None
- 6. Items to take to the Board of Directors 3900 Placitas Appeal

#### MATTERS TO AND FROM COMMITTEE MEMBERS & STAFF - Recruitment

ADJOURNMENT – 6:08 PM

Conformed Agenda Prepared by:

Conformed Agenda Approved by:

Jim Mog CC&R Officer Chair Director Eric Aiston or V. Chair Bob Dutta CC&R Committee



Cameron Park Community Services District

## Agenda Transmittal

Agenda Item #3a:	ARC23-1193/CCR23 -1036 - 3900 PLACITAS DR.
FROM:	Jim Mog, CC&R Compliance Officer Alan Gardner, General Manager
DATE:	January 8th, 2024

**RECOMMENDED ACTION:** Approve Staff's Recommendation

## Background

CC&R staff addressed a shed constructed in front of the garage at 3900 Placitas. CC&R for Bar J Ranch #7, Section 6. Unsightly Items, stipulates "All clotheslines or other storage areas, machinery and equipment shall be prohibited upon any lot unless obscured from view of adjoining streets or lots by a fence or appropriate screen."

The Committee requested removal of the shed in the October 2<sup>nd</sup> meeting with a 3-2 vote. On November 27<sup>th</sup>, staff received an appeal from the homeowner referring to screening being an acceptable solution per the CC&Rs.

Staff reviewed the CC&Rs, the appeal and the committee decision to remove with CC&R legal Counsel. Per the recommendation of legal counsel, the appeal can be met with the recommendation to approve the current shed location with proper screening.

## Recommendation

Screen the shed with a living wall of plant life that can be grown in the front of the shed (NW side looking from street to back wall of shed). The North Side of the shed (along the driveway) can be screened with plant life using a planter box for living material.

With the approval of this recommendation the owner may cancel the appeal should they be satisfied with the change in decision.

## TABLE OF CONTENTS

ARTICLE I	OverviewPage 1-2
ARTICLE II	CC&R ViolationsPage 3
ARTICLE III	CC&R Enforcement ProcessPage 4
ARTICLE IV	CC&R CommitteePage 6
ARTICLE V	CC&R Office DescriptionsPage 7
ARTICLE VI	CC&R ProcessPage 8
ATTACHMENTS	Attachment A: CA Government Code Section 61601.10 Attachment B: Temporary Variance for Hardship Attachment C: Cameron Park Fence Guidelines v5.6.30.23

#### PROCEDURE: CC&R ENFORCEMENT

#### **ARTICLE I - OVERVIEW**

- **A.** <u>Authority:</u> Pursuant to Government Code Section 61601.10 (Attachment A), in November 1986, the residents of Cameron Park voted to extend the authority of the Cameron Park Community Services District ("District" or "CPCSD") to include enforcement of the Declarations of the Covenants, Conditions and Restrictions ("CC&Rs") which are recorded in each subdivisions comprising of Cameron Park.
- **B.** <u>Funding:</u> The Cameron Park Community Services District can collect anywhere from \$7.00 to \$12.00 dollar fee per parcel to fund the CC&R enforcement program. In addition, the District will continue its efforts to seek fining authority through approved legislature of the Davis-Sterling Act. Monies received, if any, from the payment of fines levied against property owners for CC&R violations, will be used solely for the purpose of funding the Districts CC&R enforcement program. In addition, should the District be successful in recovering its attorney fees or costs of suit in a CC&R enforcement action, the recovered funds will also be re-deposited in the CC&R enforcement fund.
- **C.** <u>Goals & Objectives:</u> The objective of the District is to enforce all CC&Rs in a uniform, consistent and non-discriminatory manner. CC&R enforcement is necessary in order to preserve and enhance property values throughout the community, to protect and maintain the quality of all residential areas in Cameron Park.
- **D.** <u>**Open Communication:**</u> The District encourages members of the community to communicate to the CC&R Committee and staff any concerns or suggestions they may have concerning the enforcement of the CC&Rs or actions taken by the District, and the District encourages members of the community to report, by telephone or written complaint, possible CC&R violations to the CC&R Compliance Officer.
- **E.** <u>Enforcement Personnel:</u> The District employs a CC&R Compliance Officer who shall perform duties in a reasonable, timely and non-discriminatory manner. The District's principal objective in appointing a CC&R Compliance Officer is to provide resident property owners with a means of impartially overseeing enforcement of the CC&Rs. To this end, every agenda for a regular CC&R Committee meeting shall provide an opportunity for members of the public to directly address the committee on items of interest or concern.
- **F.** <u>Meetings:</u> The CC&R Committee shall meet, once a month to address items of interest or concern except as follows: If (a) there are no agenda items requiring a vote by the CC&R Committee and (b) the District has not received any requests from community members desiring to address the CC&R Committee, then the decision may be made to cancel the meeting. However, if two successive meetings are cancelled for any reason(s), the CC&R Committee shall convene the next regular scheduled monthly meeting. The CC&R Compliance Officer in conjunction with the CC&R Committee Chairperson may make the decision to cancel meetings. All CC&R Committee meetings shall be public.

**G.** <u>Agendas:</u> The committee shall post, on District bulletin boards and District website an agenda for each meeting at least seventy-two (72) hours prior to each meeting per Gov't. Code 54954.2.

#### PROCEDURE: CC&R VIOLATIONS

#### ARTICLE II

- **A.** <u>Investigation of CC&R Violations:</u> When the CC&R Compliance Officer receives a complaint regarding an apparent CC&R violation or if the Compliance Officer observes a possible violation, the following steps shall be taken:
  - 1.) Determine which CC&R provisions apply to the tract and if a violation exists.
  - 2.) Perform a visual inspection before taking further action. Resident complaints are received via the District website. Complainant is not required to leave name, address or telephone number. If complainant chooses to leave name, address and telephone number it becomes public record.

**B.** <u>Monthly Reports to CC&R Committee:</u> The CC&R Compliance Officer shall be responsible for the preparation of a monthly CC&R Case Management Report. The report will contain all escalating cases i.e. initial notices, final notices, pre-legal, legal, refer to legal and variances. The report will not list unverified complaints, courtesy notices, referred to outside agencies or verbal warnings.

#### PROCEDURE: CC&R ENFORCEMENT PROCESS

#### ARTICLE III

- A. First Contact Notice to Owners: The CC&R Officer will engage property owners through a variety of mediums including person to person conversations, door hangers, verbal warnings and courtesy notices.
- **B.** <u>Initial Notice to Owners:</u> When the CC&R Compliance Officer determines that a property owner and/or resident is engaging in conduct or activity or has created a condition which reasonably appears to be a violation of the CC&Rs applicable to the owner's property, the Officer shall first issue an initial notice, via first class mail, written to the recorded owner of the property. The Notice shall specifically set forth the following:
  - 1. Specific nature of the CC&R violation including a reference to the paragraph or section number alleged to be violated.
  - 2. A request that the conduct or activity constituting the alleged violation be resolved and rectified.
  - 3. Appellate steps available to the resident in relation to the violation
- **C.** <u>Final Notice to Owners:</u> In the event the property owner fails to comply with the First Notice of the CC&R violation, the CC&R Compliance Officer shall issue a Final Notice informing the property owner to contact the CC&R Officer and comply with the violation. The CC&R Officer may grant a longer time depending on the situation. Steps to appeal the violation will also be listed within the Final Notice.
- **D.** <u>Pre-Legal Notice to Owners:</u> In the event the property owner/resident fails to comply to the Final Notice of CC&R violation, the CC&R Compliance Officer may issue a Pre-Legal Notice informing the property owner of the date, time and place of the meeting and the District's intent to forward said CC&R violation to Districts legal counsel. All Pre-Legal Notices are to be sent by First Class mail with tracking number. The meeting will be held in open session unless otherwise advised by legal counsel to meet in closed session in accordance with existing law set forth in the Brown Act. The Committee shall open the meeting and allow a reasonable time for all information as follows:
  - Compliance Officer presents all facts and circumstances comprising of the alleged violation of the CC&Rs.
  - The property owner shall then be given the opportunity to present any evidence, witnesses or comments.
  - The Committee shall afford interested community members and each member of the committee an opportunity to address issues, questions, evidence or make a relevant comment.
  - The CC&R Committee recommendation, by motion and vote for Legal Action, shall be forwarded to the Board of Director's by the CC&R Compliance Office.
- **E.** <u>Hearing Continuance:</u> If the property owner/resident demonstrates, to the CC&R Compliance Officer good cause as to why he/she cannot attend the scheduled meeting, the requesting party shall be

granted one continuance as a matter of right. The hearing shall be rescheduled to the next regularly scheduled CC&R meeting and notice of the meeting shall be sent to the property owner.

- **F.** <u>Failure to Appear</u>: If the property owner/resident fails to appear at the meeting or to request continuance, the Committee shall proceed with the meeting and may reach a decision based upon the presentation of the CC&R Compliance Officer and the testimony, if any of other interested parties.
- **G.** <u>Failure to Comply (Pre-Legal Notice)</u>: If the property owner fails to participate in a meeting to resolve the alleged CC&R violation, or the property owner has been found by the CC&R Committee to be in violation of the applicable CC&Rs, or if the property owner fails to correct the condition or to cease the activity constituting the alleged violation, the CC&R Committee's recommendation shall be referred to the CPCSD Board of Director's for final disposition. The Board may affirm or overturn the decision of the CC&R Committee. If the Committee's action is upheld, refer the matter to legal counsel with instructions to pursue all appropriate legal and/or equitable remedies to compel compliance.
- **H.** <u>Repeat Offenders:</u> If the property owner repeats a prior violation, then the CC&R Compliance Officer shall issue a notice via first class mail, written to the recorded owner of the property. The notice shall specifically set forth the following:
  - 1. Specific nature of the CC&R violation including a reference to the paragraph or section number alleged to be violated.
  - 2. A request that the conduct or activity constituting the alleged violation is resolved and rectified.
  - 3. Appellate steps available to the owner in relation to the violation.
  - 4. A statement that if the property owner fails to timely comply, then the District's next enforcement step will be the step after the last step that the District had previously taken upon the prior violation that has been repeated.

The notice applies no matter when the prior violation occurred. A repeat of a prior violation is a violation that is the same or substantially similar to the prior violation. For example, a repeat of a prior violation is when an owner had parked a recreational vehicle without it being properly screened in violation of the CC&Rs and then later parks a different recreational vehicle without screening in violation of the CC&Rs.

#### PROCEDURE: CC&R COMMITTEE

#### ARTICLE IV

#### General Description of the CC&R Citizen Committee Selection & Appointment:

Members of the community are hereby appointed and designated by the District Board President as members of the CC&R Committee per Policy 3060 Board Committees

Interested community members are to submit for selection process;

- a. Previous experience on volunteer committees
- b. Reason for wanting to be a committee member are specified.
- c. Availability to participate in the meetings and other likely responsibilities of a Committee member.

#### Tasks to be performed by CC&R Committee Members:

- Conduct meetings referred to the Committee by the CC&R Compliance Officer.
- Recommend legal action to the CPCSD Board to compel compliance of CC&R infractions.
- Review and update policies and procedures for ultimate approval by the Board
- Conduct open communication with the public in collaboration with the CC&R Officer.

#### PROCEDURE: ROLES OF COMMITTEE AND STAFF:

#### **ARTICLE V - OFFICERS**

- Chairperson Conduct all meetings
- Vice-chairperson Shall back up Chairperson
- <u>Officer Nomination Procedures</u> The Committee officers shall be elected at the January meeting by a quorum vote of the committee, and shall take over responsibilities immediately after officer selection.
- <u>Quorums</u> For valid action, the Committee can only take action if a quorum of at least three (3) voting members are present at a duly noticed meeting. A valid action requires a unanimous vote with three (3) members present.
- <u>Role of District Staff</u> The CC&R Compliance Officer or an individual appointed by the General Manager shall act as secretary, take notes of meetings, create and issue all correspondence and other memoranda to and from the Committee
- <u>Attendance Requirements</u> If a member of the Committee fails to attend three consecutive regular meetings, without good cause, a new member will be chosen as a replacement to fill the vacancy.

#### PROCEDURE: CC&R PROCESS:

#### ARTICLE VI

<u>Amendment to Existing CC&Rs</u>: CC&Rs may be amended in accordance with the amendment provisions contained in the CC&Rs and other legal requirements, if any. It shall be the responsibility and obligation of property owners to provide the District with a copy of any amendments passed by the necessary percentage of property owners as described in each CC&R. The District however, may respond to inquiries and offer suggestions concerning proposed amendments when such input or comment is requested by the proponents of the amendment. The District website provides a guide and procedures for amending CC&R's.

<u>Temporary Variance for Hardship</u>: The CC&R Committee may grant a temporary variance for hardship (Attachment B.) Temporary Variance for Hardship was approved by the CC&R Committee on January 7<sup>th</sup> 2019. This process for a temporary variance and its requirements for approval are specific and are not permitted in any CC&R that prohibits variances.

### Attachment A

#### Section 61601.10 of the Government Code:

(a) Notwithstanding the provisions of Section 61600, whenever the board of directors of a district listed in subdivision (b) determines by resolution that it is feasible, economically sound, and in the public interest, and if a majority of the voters voting on the proposition vote in favor of the additional purpose pursuant to Section 61601, the district may enforce the covenants, conditions, and restrictions adopted for each tract within the district for the purposes of maintaining uniform standards of development within each tract as adopted in the covenants, conditions, and restrictions. The district shall exercise the duties of an architectural control committee for any tract only to the extent that an architectural control committee is authorized by the covenants, conditions, and restrictions that apply to the tract. For the purposes of this subdivision, "tract" means any parcel of land for which the county or the city has authorized development. The district may divest itself of the power in the same manner as the power was acquired.

(b) This section shall apply only to the following districts:

(1) Bel Marin Keys Community Services District.

- (2) Big River Community Services District.
- (3) Brooktrails Community Services District.
- (4) Cameron Estates Community Services District.
- (5) Cameron Park Community Services District.
- (6) El Dorado Hills Community Services District.
- (7) Golden West Community Services District.
- (8) Lake Shastina Community Services District.
- (9) Rancho Murieta Community Services District.
- (10) Salton Community Services District.
- (11) Sea Oasis Community Services District.
- (12) Stallion Springs Community Services District.
- (13) Tenaja Community Services District.
- (14) Springfield Meadows Community Services District.
- (15) Wallace Community Services District.
- (16) Mountain House Community Services District.
- (17) Bear Valley Community Services District.

## Attachment B

#### Temporary Variance for Hardship.

1. a. Property owners requesting a temporary variance due to a hardship must submit a request to the CC&R Committee. A \$50.00 application fee will be due at that time. The CPCSD will place the property owner's request on the CC&R Committee's meeting agenda for review and action.

b. After the property owner obtains the CC&R Committee's approval for the temporary variance, conditioned on the property owner obtaining written signed consents from proximal neighbors ("conditional approval"), then the property owner must engage proximal neighbors as follows.

c. Within thirty days of the CC&R Committee giving conditional approval for the temporary variance, the property owner must obtain written signed consent to the variance from no less than 66.7% of the property owners that are both within (i) 250 feet of the subject property boundary and (ii) within the same subdivision. CC&R Officer reserves the right to reasonably adjust the distance on a case by case basis when additional property owners may be affected.

d. The property owner must obtain the written signed consent pursuant to 1.a. above on a form provided by the District, which outlines the proposed variance.

e. If the property owner is able to obtain the required consents, then they may submit the form to the CC&R Compliance Officer for final approval.

- 1. Upon the CC&R Compliance Officer's final approval:
  - a. The temporary variance will be granted for a period of 60 days from the final approval. The variance will be posted on the CPCSD website and in a conspicuous location at the District Office during that time.
  - b. If after 60 days no complaints pertaining to the requested temporary variance have been submitted to the CC&R Compliance Officer, the temporary variance will automatically convert to the full timeframe as approved by the CC&R Committee not to exceed 12 months from commencement. If the CC&R Compliance Officer receives complaints within the 60-day period, then the CPCSD will notify the property owner of the complaints, and the CC&R Committee will place the matter of the temporary variance on its meeting agenda for review and action, which may include termination of the temporary variance.
  - c. A \$50.00 administrative fee will apply and must be paid prior to the temporary variance going into effect.
- 2. If a property owner would like to renew the temporary variance:

- a. The CC&R Compliance Officer must receive written notification of the request to renew at least 60 days prior to the expiration of the temporary variance.
- b. Once the CC&R Compliance Officer receives the request to renew, it will place the matter of the renewal on the CC&R Committee's meeting agenda for review and action, which may include granting the request for the renewal. While the request is pending, the temporary variance will remain in effect.
- c. A request for variance is not required for renewal. However, the District will send the owner's renewal request to the neighboring property owners as determined per 1(a) of this procedure at least fifteen days before the CC&R Committee decides whether to grant the property owner's request, to allow for public comment.
- d. An additional \$50.00 Administrative Fee will also apply and must be paid for each subsequent renewal of the variance.
- 3. Once a variance is granted, the following conditions will also apply:
  - a. If the subject property is sold, the temporary variance will be automatically terminated.
  - b. If the property owner deviates from any of the conditions imposed by the CC&R Committee, then the variance will be terminated immediately upon confirmation of the deviation by the CPCSD CC&R Compliance Officer.

#### Variances will not be granted where a given set of CC&Rs explicitly prohibit such variances.

## Attachment C



## **Cameron Park Fence Guidelines**

Fences are one of the many property improvements that residents use today to protect privacy and pets as well as establishing property lines. While we may think there is a basic right to put up a fence with any design, it is not the case. Height, placement, and design with a design review approval from the Cameron Park Community Services District (CPCSD) is required and permission from a joining neighbor is recommended.

Many disputes about fences can arise when homeowners do not understand fence laws in El Dorado County. There are laws and regulations for fences within El Dorado County to help residents protect themselves from those issues which create domestic disputes.

The following guidelines will help you understand the Cameron Park requirements with fences. These guidelines are written using the El Dorado County Code 130.30.070. Please review these guidelines when planning a fence project. Remember, it is always a good idea to do your due diligence and get your approvals prior to starting the project.

Fence Height:

Back yard fences – Not to exceed 7' maximum height with CPCSD Architectural Review Committee (ARC) approval. This includes lattice tops, header, and kickers. The height is measured from the natural grade to the top of the highest point of the fence construction. Any fences over 7' tall will require CPCSD and El Dorado County permits.

Side Yard fences – Not to exceed 7' maximum height with CPCSD ARC approval. This includes lattice tops, headers, and kickers. This is within the front setback established in your CC&Rs. If your side yard fence encroaches into your front setback, then the fence must stair step down to a maximum of 48" if it is 50% open construction or 40" if it is closed construction (Open meaning not fully closed to visibility).

Front yard fences – Not to exceed 40" if the fence is of closed construction and a maximum of 48" if the fence is 50% open construction. CPCSD ARC approval is required. No lot shall have a frontage fence over 48" (open construction) or 40" (closed construction) enclosing the frontage of a property. Lots with multiple road frontages will require additional setbacks for cross visibility.

No frontage fence will be permitted within 10' of the front property line or easement. If you need to have your easement established, please contact EDC County Planning Department.

#### Design:

Architectural designed fences with wood, construction such as redwood slat and pressure treated posts will be acceptable pending the ARC review. Additionally, steel fabricated framed fences, steel posts, wrought iron fences with harmonious designed features are acceptable.

Chain link, barbed wire, and agricultural wire fencing will not be permitted. All fence designs are subject to review and approval by the Cameron Park Community Services District Architectural Review Committee to determine if the fence design meets CC&Rs, EDC Code and the design intent for that neighborhood.

Side yard gates shall be of closed construction to conceal all stored items behind the fence line. Cattle gates or chain link gates will not be accepted.

#### Location:

Back yard fences and side property line fences may be installed on the property line. It is the responsibility of the property owner to ensure the boundary lines are correct. This may require a surveyor to mark the proper line locations.

In some cases, this may be done on the side and back easements, but you will need to check with the utility company to ensure that you are not installing over a utility line. If the fence is to be taken down by the utility company. It will be at the owner's expense if the above recommendations are not met.

Front fences that are within the above requirements for front yard fencing will still be required to be 10' back from the front property line.

#### Approval Requirements:

All fences that are to be built or replaced require Cameron Park CSD approval through the Architectural Review Committee. If the fence is being replaced like for like, you will not need Cameron Park ARC approval, but it is a good idea to let the CSD offices know to help manage questionary calls or complaints while the work is being done. The County of El Dorado does not require a permit for a fence under 7' tall but your CC&Rs do require a review and approval.

Any fence that is requested over 7' tall will require both Cameron Park ARC approval and El Dorado County approval.

Retaining Walls: All retaining walls require an El Dorado County permit. A fence built on top of a retaining wall will have a combined height of 7' as a maximum height.

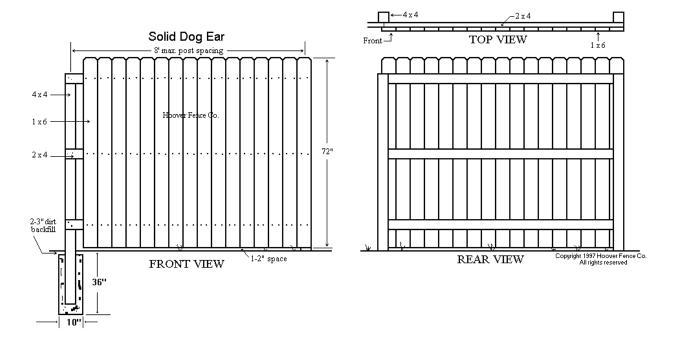
\*Note: Fire requirements may be applicable to any fence or gate installed within 5'-10' of any structure. Please inquire with your local fire agency about these requirements. Good Neighbor Fence recommendations:

A good neighbor fence is a shared fence. We recommend communicating with your neighbor of whom you share the fence with. If you build a fence on your property line that is shared with a neighbor and wish to consume the cost of the fence, you are not required to seek compensation from your neighbor. At the same time, absorbing the cost of the fence does not entitle you to special privileges over your neighbor's desires. As a good neighbor, a shared fence with multiple property owners should be discussed to determine maintenance of the fence on their side of the fence. Shared costs are recommended to insure there is no dispute.

Disputes over fences are a court matter between you and your neighbor. The Cameron Park CSD and El Dorado County considers these domestic disputes and will not aid in the matter.

If you are planning on building or replacing a fence, you are recommended to send a letter to the other impacted homeowners. This letter is known as a good neighbor fence letter and should include:

- A description of the issue to build or replace a fence. This helps neighbors know why the work needs to be done.
- A solution to the problem. This may include design.
- The timeline in which the project will be started and completed.
- Cost of the project and what parties will be paying for the fence.
- Signature lines for all parties involved to confirm acceptance.



## Closed Construction Fence Example:

Minimum 50% Open Constructed Fence Example:





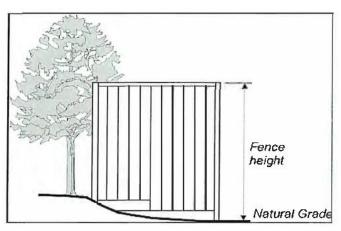
For all other questions and supporting documents. Please review the El Dorado County Building Code 130.30.070. Fences, Walls, and Retaining Walls.

#### El Dorado County Code

#### Sec. 130.30.070 Fences, Walls, and Retaining Walls.

A. Measurement of Fence Height. Fence height shall be measured as the vertical distance between the natural or finished grade at the base of the lowest side of the fence, and the top edge of the fence material, as shown in Figure 130.30.070.A (Example: Fence Measurement) below in this Section:

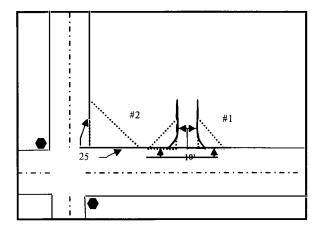
Figure 130.30.070.A Example: Fence Measurement



- B. Front Yards. In all zones and for non-agricultural uses, the following fence and wall requirements shall apply within required front yard setback areas:
  - 1. Fences or walls at least 50 percent open shall be allowed up to a height of seven feet in both primary and secondary front yard setbacks, as determined in Subsection 130.30.050.A.4.a (Double Frontage Corner Lots) above in this Chapter.
  - 2. Fences or walls which are less than 50 percent open shall not exceed 40 inches in height in the primary front yard setback.
  - 3. The setback for a retaining wall greater than 36 inches in height may be reduced by 50 percent where the slope gradient for the front half of the lot exceeds 25 percent, providing:
    - a. The exposed height shall not exceed seven feet.
    - b. Any fence erected on the top of a retaining wall shall meet the requirements identified in this Section for height, construction, and cross-visibility area (CVA) purposes.
  - 4. Retaining walls that exceed the standards in 3.a above in this Section shall be subject to a Minor Use Permit in compliance with Section 130.52.020 (Minor Use Permit) in Article 5 (Planning Permit Processing) of this Title.
  - 5. Retaining walls necessary to provide site access or that do not exceed 36 inches in exposed height shall not be subject to setback requirements. In addition, such walls may be allowed within public utility easements but not within drainage easements.
  - 6. Fences or walls less than 50 percent open may be allowed up to a height of seven feet in the secondary front yard setback, but not less than 10 feet from the property line, right-of-way, or road easement where the property line is the center line of the road, subject to the cross-visibility area (CVA) restrictions in Subsections B.7 and B.8 (Front Yards) below in this Section.
  - 7. At a corner formed by any encroachment onto a road, no fence or wall greater than 40 inches in height shall be placed within the CVA consisting of a triangle having two sides 10 feet long, running along the driveway/encroachment edge and the road edge-of-pavement, said length beginning at their

intersection, and the third side formed by a line connecting the two ends, as shown in Figure 130.30.070.B (Cross Visibility Area [CVA]) below in this Section (See #1 above in this Section).

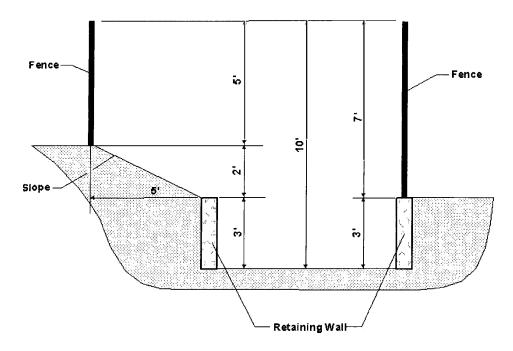
8. On corner lots, no fence or wall greater than 40 inches in height shall be placed within the CVA consisting of a triangle having two sides 25 feet long, running along each right of way or road easement, said length beginning at their intersection, and the third side formed by a line connecting the two ends, as shown in Figure 130.30.070.B (Cross Visibility Area [CVA]) below in this Section (See #2 above in this Section):



#### Figure 130.30.070.B Cross Visibility Areas (CVA)

- C. Side and Rear Yards. In all zones, fences, walls, cut retaining walls, or fences and walls that are erected within five feet of a retaining wall shall be allowed within required side and rear yard setbacks to a maximum cumulative height of seven feet. Fences, walls, or fences and walls that are erected within five feet of a retaining wall such that the cumulative height exceeds seven feet, but does not exceed ten feet in cumulative height, may be allowed subject to the following:
  - 1. Where the height of the fence or fence and wall is more than seven feet above the natural or finished grade of the adjacent property, a signed and notarized statement from the adjacent property owners that the proposed fence or wall, as described or shown in an attached exhibit, will not impact their view nor will it restrict light or movement of air and, therefore, they have no objection to the construction of the fence or wall;
  - 2. Director review of the notarized statement(s) to determine if it adequately represents the adjacent affected property. If such determination is made by the Director, the proposed fence or wall shall be approved through the Administrative Permit process in compliance with Section 130.52.010 (Administrative Permit, Relief, or Waiver) in Article 5 (Planning Permit Processing) of this Title. The Director may require additional notarized statements from neighboring properties if, in his/her opinion, they may be impacted by the fence or wall; and
  - 3. Issuance of a building permit where required by the applicable Building Code (Title 110—Buildings and Construction, of the County Code of Ordinances).
- D. Agricultural Uses. On lots that are located in the R1A, R2A, R3A, RE, RL, AG, PA, LA, FR, and TPZ zones, agricultural fencing, as defined in Article 8 (Glossary: see "Agricultural Fencing") of this Title, shall be allowed in any setback area provided it does not exceed 14 feet in height.
- E. Retaining Walls. For the purposes of calculating fence or wall height, the height of a retaining wall is included in the calculation if the fence or wall is located on top of or within five feet of the retaining wall. A sloped area, if it exists between the retaining wall and the fence or wall shall be included in the height calculations as noted in Figure 130.30.070.C (Example: Retaining Wall/Fence Measurements) below in this Section.

#### Figure 130.30.070.C Example: Retaining Wall/Fence Measurements



- F. Fences shall not be allowed within a road easement or county-maintained right-of-way except as provided below:
  - 1. Gates and decorative entryways to a non-county maintained road system subject to the requirements under Section 130.30.090 (Gates) below in this Chapter;
  - 2. In RE, RL, AG, PA, LA, FR, and TPZ zones, agricultural fencing as defined in Article 8 (Glossary: see "Agricultural Fencing") of this Title, may be located within a county-maintained right-of-way or noncounty maintained road easement, provided that the fence is located a minimum of five feet outside of all improved areas, including roadside drainage features and cut or fill slopes. When located within a county-maintained right-of-way or non-county maintained road easement, the property owner shall be required to remove or relocate said fence at the time any work or improvements are being made within the right-of-way or at the County's discretion when necessary to ensure the public health, safety, and welfare.
- G. Concertina wire, serpentine wire, barbed wire, razor wire, and other similar fencing materials capable of inflicting significant physical injury shall be prohibited. A Minor Use Permit will be required to allow these materials if it can be demonstrated that the proposed fencing is reasonably necessary to protect persons or property and will not constitute a safety hazard to members of the public conducting themselves in a lawful manner. In no event shall these fencing materials protrude into or over the public right-of-way. These regulations shall not apply to fencing required by court order, or when being used for animal husbandry and/or grazing operations.
- H. Fences and walls not located within any of the required setback or cross-visibility areas are limited in height only by the building height limitations of the zone in which they are located.
- A building permit shall be required, for any fence over seven feet in height, in compliance with Chapter 110.16 (Uniform Building Code) of Title 110 (Buildings and Construction) of the County Code of Ordinances, or as otherwise required by Title 110.
- J. Fences or walls shall not exceed the requirements of this Section unless and until a Minor Use Permit is granted in compliance with Section 130.52.020 (Minor Use Permits) in Article 5 (Planning Permit Processing) of this Title.

- K. Columns, pilasters, and support structures, and the decorative elements thereon associated with a fence or gate located on or within required setbacks may exceed the height limit provided they meet the following criteria:
  - 1. They do not exceed eight feet in height;
  - 2. They are not located closer than 16 feet on center;
  - 3. The fencing materials do not cumulatively exceed the see-through fence standard, where applicable; and
  - 4. They do not interfere with the cross visibility area (CVA) associated with any street or driveway.

# CC&R Violation Manager Case Detail Report

Case#	Status	Violation(s)	#	Street	
CCR23-1085	Courtesy Notice Sent	Creekside Estates Unit No. 1 - Special Provisions 13 - Vehicle Restrictions - Open	2886	CAMBRIDGE	Rd
		Cameron Park North Unit No. 2 - Vehicle	2000	0, 11101110 02	
		Parking and Storage - Closed			
		Cameron Park North Unit No. 2 - Clause 3			
		Architectural Review Required - Open			
		Cameron Park North Unit No. 2 -			
CCR23-1084	Courtesy Notice Sent	Improperly Stored Materials - Open	3793	ARCHWOOD	Rd
	,	Cameron Park Unit No. 12 - Section 11:			
CCR23-1079	Courtesy Notice Sent	Improperly stored materials - Open	2510	EAGLE	LN
		Cameron Park Unit No. 12 - Section 11:			
		Improperly stored materials - Open			
		Cameron Park Unit No. 12 - Section 10			
CCR23-1078	Courtesy Notice Sent	Open	2524	SANDPIPER	Way
		The Highlands Unit No. 1 - CLAUSE 4.f)			
		Trailer and Recreational Vehicle Storage -			
CCR23-1061	Courtesy Notice Sent	Open	2539	STARBUCK	Rd
		Cameron Ridge Unit No. 2 - Article 2			
		Architectural and Use Restrictions - 2.14			
CCR23-1055	Courtesy Notice Sent	Animals - Open	7046	KENTFIELD	Dr
		Cameron Park North Unit No. 7 - Animals -			
CCR23-1041	Courtesy Notice Sent	Open	3433	LA CANADA	Dr
		Bar J Ranch Unit 7 - 6. Unsightly Items -			
CCR23-1036	Courtesy Notice Sent	Open	3900	PLACITAS	Dr
		Eastwood Park Unit 5 - Article 3. Use			
CCB20-1012	Courtesy Notice Sent	Restrictions - 3.04 Parking Vehicles - Open	3210	CHASEN	Dr
CCN20-1012	Courtesy Notice Sent	Creekside Estates Uniit No. 5 - Improperly	5210	CHASEN	
		Stored Materials - Closed			
		Creekside Estates Unit No. 5 - Section 4:			
		Use Restrictions - 4.04 Animals - Open			
		Creekside Estates Unit No. 5 - Section 3: Architectural Control - 3.01 General			
CCR19-1085	Courtesy Notice Sent	Limitation - Open	2719	JUSTIN WOODS	Ct
55.15 1005		Cameron Park North Unit No. 2 - Vehicle	2,13		
CCR23-1076	Final Notice Sent	Parking and Storage - Open	3605	MILLBRAE	Rd
55125 1070		Cameron Park North Unit No. 2 - Vehicle	5005		nu -
CCR22-1074	Final Notice Sent	Parking and Storage - Open	3600	MILLBRAE	Rd
CCN25-1074		i ai king and Storage - Open	3000		Nu

·		The Highlands Unit No. 5 - CLAUSE 7	1		
		Closed			
CCD22 1110	Final Matine Cant	The Highlands Unit No. 5 - CLAUSE 4.e)	2240		Du
CCR22-1110	Final Notice Sent	Building Regulations - Open	3240	BENTLEY	Dr
		Cameron Park North Unit No. 1 -			
		Inappropriately stored materials - Open			
		Cameron Park North Unit No. 1 -			
		Improperly Stored Vehicle - Open			
		Cameron Park North Unit No. 1 - Failure to			
		Obtain Architectural Review Committee			
CCR19-1007	Final Notice Sent	Approval - Open	3951	LOS SANTOS	Dr
		The Highlands Unit No. 5 - CLAUSE 4.e)			
CCR23-1071	Initial Notice Sent	Building Regulations - Open	3190	BENTLEY	Dr
		Cameron Park North Unit No. 2 - Vehicle			
		Parking and Storage - Open			
		Cameron Park North Unit No. 2 -			
CCR23-1068	Initial Notice Sent	Improperly Stored Materials - Open	3053	KNOLLWOOD	Dr
		Cameron Park North Unit No. 3 - Vehicle			
CCR23-1059	Initial Notice Sent	Restrictions - Open	3801	SHERIDAN	Rd
001120 1000		Cameron Park North Unit No. 3 - Vehicle	0001		
CCR23-1057	Initial Notice Sent	Restrictions - Open	3759	SHERIDAN	Rd
CCN25-1057		Cameron Park North Unit No. 3 - Vehicle	5755	SHENDAN	Nu
CCR23-1056	Initial Notice Sent	Restrictions - Open	3758	SHERIDAN	Rd
CCR23-1030		Bar J Ranch Unit 7 - 6. Unsightly Items -	5738	SHEKIDAN	кu
CCP22 1046	Initial Notice Sent		3560	COVELLO	Cir
CCR23-1040		Open Cameron Park North Unit No. 7 -	5300	COVELLO	CII
		Improperly Stored Materials - Closed			
CCD22 4020		Cameron Park N. 7. Section 16.(f) - Property		MONTERFLUO	
CCR23-1038	Initial Notice Sent	Maintenance Open	2871	MONTEBELLO	Way
		The Highlands Unit No. 5 - CLAUSE 4.e)			
CCR23-1008	Initial Notice Sent	Building Regulations - Open	3210	BENTLEY	Dr
		Eastwood Park Unit #1 - Clause 3.10 Trash -			
CCR22-1106	Initial Notice Sent	Open	3282	VELD	Way
		Cambridge Oaks Unit 1 - Garbage and			
		Refuse Disposal - Closed			
CCR22-1049	Initial Notice Sent	Cambridge Oaks Unit 3 - 24. Animals - Open	4733	THOREAU	Dr
		Cameron Park North Unit No. 2 - Vehicle	I		
		Parking and Storage - Open			
		Cameron Park North Unit No. 2 - Clause 3			
CCR23-1014	Pre Legal Notice Sent	Architectural Review Required - Open	2885	HOLLY HILLS	LN
		Creekside Estates Uniit No. 5 - Boat parked	Ī	1	
CCR23-1047	Pre-legal Notice Sent	on street - Open	2603	JULIE	Ct
<b></b>		Cameron Park Unit No. 11 - Improperly		1	
-		Stored Vehicle - Open		ROYAL PARK	Dr

ľ			Cameron Park North Unit No. 3 -			
			Improperly Stored Materials - Open			
			Cameron Park North Unit No. 3 - Vehicle			
	CCR22-1099	Pre-legal Notice Sent	Restrictions - Open	3831	SHERIDAN	Rd

Number of Cases: 39

CC&R Violation Manager Case Detail Report Generated: 1/3/2024 3:31 PM